

Mammoth Lakes Trails and Public Access Foundation

SATSS: "Selected Points from the MLTPA GIC"

October 31, 2008



POINT NAME
Southern terminus of public right- New MLTPA # 0016
of-way on Ranch Road, south of gate

Point Location
Southern terminus of public right-of-way on Ranch Road, south of gate

USFS Route Designation # —

Documented By: Pete Beck **Date:** 9/3/06

Phone: (760) 934-9332 Email: ffpbeck@yahoo.com

	C	No.==0
GENERAL	SUMMER	NOTES:
Summer Use N	Automobiles	N Potential substantial winter egress point from Hidden
Winter Use N	Backcountry	Lake/Sherwins
Urban Limit N	General Access Point	<u>N</u>
Parking N	Biking	_
Public Transport N	Unpaved	
Signage N	Paved	
Bathroom N	Road	
WINTER	Birding	<u>N</u>
Backcountry	Boating Access	_
General Access Point N	Motor	N
Kicker Zone N	Non-Motor	N
Ski/Snowboard N	Bouldering	N
Ski/Snowboard Access N	Bow Hunting	N
Ski/Snowboard Egress N	Camping	
Biathlon N	Tent	N
Dog Sledding N	RV	N I
Ice Climbing N	Caving	N
Ice Fishing N	Climbing	N
Ice Skating N	Equestrian	
MMSA	Commercial Packing	N I
Access Point N	Packing	
Egress Point N	Trail Riding	
Nordic	Commercial Trail Riding	
Groomed, Fee Area N	Fall Color Viewing	N
Groomed, Public N	Fishing	"
Ungroomed, Public N	Lakes from Shore	N
Pets	Streams/Creeks	
Area N	Frisbee Golf	<u> </u>
Walking N	Hiking/Walking	<u>"</u>
		
Snowmachine	Paved	
Trail N	Unpaved	<u>N</u>
Open Area N	ону	_
Snowplay	ATV	
Fee Area N	Motorcycle	<u>N</u>
Public N	Pets	
Snowshoe	Area	N
Trail N	Walking	N
Open Area N	Running	
Vistas N	Cross-Country	N
Winter Camping N	Trail	N
Winter Hiking/Walking	Swimming Access	N
Groomed N	Vistas	N
4-Season N	Wildflowers	N
Workforce N	Workforce	N



Photo #1 NotesCondition photo



Photo #2 Notes Site photo



Photo #3 Notes Site photo



Photo #4 Notes Site photo

New MLTPA # 0016 Old MLTPA # 16 POINT NAME Snowcreek V between units 757 New MLTPA # 0017 and 758 Old MLTPA # 17

Point Location Snowcreek V between units 757 and 758

USFS Route Designation # -

Documented By: John Wentworth **Date:** 11/1/06

Phone: (760) 934-1279 Email: johnwentworth@mltpa.org

Alt Phone: (760) 934-3154

GENERAL	SUMMER	NOTES:
Summer Use Y	Automobiles N	NOTES.
Winter Use Y	Backcountry	Not are if this paint and are arised and are are
	· —	Not sure if this point crosses private property; is this an
Urban Limit Y	General Access Point Y	HOA access point through the fence, or personal access?
Parking N	Biking	
Public Transport N	Unpaved Y	Church
Signage N	Paved N	Street Address
Bathroom N WINTER	Road N Birding Y	450 Fairway Dr. Unit # 757, 758
Backcountry	Boating Access	
General Access Point Y	Motor N	
Kicker Zone Y	Non-Motor N	
Ski/Snowboard N	Bouldering N	
Ski/Snowboard Access Y	Bow Hunting N	
- /		
. ,	Camping	
Biathlon N	Tent N	
Dog Sledding N	RV N	
Ice Climbing N	Caving N	
Ice Fishing N	Climbing	
Ice Skating N	Equestrian	
MMSA	Commercial Packing N	
Access Point N	Packing N	
Egress Point N	Trail Riding N	
Nordic	Commercial Trail Riding N	
Groomed, Fee Area N	Fall Color Viewing Y	
Groomed, Public N	Fishing	
Ungroomed, Public Y	Lakes from Shore N	
Pets	Streams/Creeks N	
Area Y	Frisbee Golf N	
Walking Y	Hiking/Walking	
Snowmachine	Paved N	
Trail N	Unpaved Y	
Open Area N	OHV	
Snowplay	ATV N	
Fee Area N	Motorcycle N	
Public N	Pets	
Snowshoe	Area Y	
Trail Y	Walking Y	
Open Area Y	Running	
Vistas	Cross-Country Y	
Winter Camping N	Trail Y	
Winter Hiking/Walking	Swimming Access N	
Groomed N	Vistas	
4-Season Y	Wildflowers	
Workforce N	Workforce N	



Photo #1 Notes Site photo



Photo #2 Notes Site photo



Photo #3 Notes Site photo



Photo #4 Notes Condition photo

New MLTPA # 0017 Old MLTPA # 17 POINT NAME Kerry Meadow New MLTPA # 0019
Old MLTPA # 19

Point Location East of Snowcreek V

USFS Route Designation # -

Documented By: John Wentworth **Date:** 11/1/06

Phone: (760) 934-3154 Email: johnwentworth@mltpa.org

Alt Phone: (760) 934-1279

GENERAL	SUMMER NOTI	ES:
Summer Use Y	Automobiles Y Public	c function area (weddings, etc.)
Winter Use N	Backcountry	
Urban Limit N	General Access Point Y	
Parking Y	Biking	
Public Transport N	Unpaved Y	
Signage N	Paved N	
Bathroom N	Road N	
WINTER	Birding N	
Backcountry	Boating Access	
General Access Point N	Motor N	
Kicker Zone N	Non-Motor N	
Ski/Snowboard N	Bouldering N	
Ski/Snowboard Access N	Bow Hunting N	
Ski/Snowboard Egress N	Camping	
Biathlon N	Tent N	
Dog Sledding N	RV N	
Ice Climbing N	Caving	
Ice Fishing N	Climbing	
Ice Skating N	Equestrian	
MMSA	Commercial Packing N	
Access Point N	Packing Y	
Egress Point N	Trail Riding Y	
Nordic	Commercial Trail Riding Y	
Groomed, Fee Area N	Fall Color Viewing Y	
Groomed, Public N	Fishing	
Ungroomed, Public N	Lakes from Shore N	
Pets	Streams/Creeks N	
Area N	Frisbee Golf N	
Walking N	Hiking/Walking	
Snowmachine	Paved N	
Trail N	Unpaved Y	
Open Area N	OHV	
Snowplay	ATV Y	
· · · · · · · · · · · · · · · · · · ·		
Fee Area N Public N	Motorcycle Y Pets	
Public N Snowshoe		
Trail	Area Y Walking Y	
Open Area N	Running	
Vistas N	Cross-Country Y	
Winter Camping N	Trail Y	
Winter Camping N	Swimming Access N	
Groomed N	Vistas Y	
4-Season N		
Workforce N	Workforce N	



Photo #1 Notes Condition photo



Photo #2 Notes Site photo



Photo #3 Notes Site photo

Photo #4 Notes

New MLTPA # 0019 Old MLTPA # 19 POINT NAME Meadow Ln. access to Mammoth New MLTPA # 0023
Creek Park Old MLTPA # 23

Point Location Eastern terminus of Meadow Ln.

USFS Route Designation # -

Documented By: Pete Beck **Date:** 9/3/06

Phone: (760) 934-9332 Email: ffpbeck@yahoo.com

GENERAL	SUMMER	NOTES:
Summer Use Y	Automobiles	N Parking at Mammoth Creek Park
Winter Use N	Backcountry	Access primarily for residents of Meadow Lane to Main
Urban Limit N	General Access Point	
Parking N	Biking	Two entrances: 1 for Main Path and Mammoth Creek; 1
Public Transport N	Unpaved	for Mammoth Creek Park
Signage N	Paved	Υ
Bathroom N	Road	N
WINTER	Birding	N
Backcountry	Boating Access	-
General Access Point N	Motor	N
Kicker Zone N	Non-Motor	N
Ski/Snowboard N	Bouldering	N
Ski/Snowboard Access N	Bow Hunting	N
Ski/Snowboard Egress N	Camping	
Biathlon N	Tent	N
Dog Sledding N	RV	N
Ice Climbing N	Caving	
Ice Fishing N	Climbing	N
	_	<u></u>
Ice Skating N	Equestrian	
MMSA	Commercial Packing	
Access Point N	5 - 5	N
Egress Point N	Trail Riding	
Nordic	Commercial Trail Riding	
Groomed, Fee Area N	Fall Color Viewing	N
Groomed, Public N	Fishing	
Ungroomed, Public N	Lakes from Shore	
Pets	Streams/Creeks	
Area N	Frisbee Golf	N
Walking N	Hiking/Walking	
Snowmachine	Paved	Y
Trail N	Unpaved	Υ
Open Area N	OHV	-
Snowplay	ATV	N
Fee Area N	Motorcycle	N I
Public N	Pets	
Snowshoe	Area	N
Trail N	Walking	
Open Area N	Running	
Vistas N	Cross-Country	Y
Winter Camping N	Trail	'
Winter Hiking/Walking	Swimming Access	<u>·</u>
Groomed N	Vistas	"
4-Season N	Wildflowers	N
Workforce N	Workforce	Υ



Photo #1 Notes Site photo



Photo #2 Notes Condition photo



Photo #3 Notes Signage photo



Photo #4 Notes Site photo

New MLTPA # 0023 Old MLTPA # 23 POINT NAME Tamarack St. New MLTPA # 0027
Old MLTPA # 27

Point Location Southern terminus of Tamarack St.

USFS Route Designation # -

Documented By: Pete Beck **Date:** 9/3/06

Phone: (760) 934-9332 Email: ffpbeck@yahoo.com

GENERAL	SUMMER	NOTES:
Summer Use Y	Automobiles	N Open area about 100 yards from trailhead, which is
Winter Use Y	Backcountry	about 100 feet down a private road
Urban Limit N	General Access Point	·
Parking N	Biking	 _
		v l
Public Transport N	Unpaved	
Signage N	Paved	
Bathroom N	Road	
WINTER	Birding	<u>N</u>
Backcountry	Boating Access	
General Access Point Y	Motor	N
Kicker Zone N	Non-Motor	N
Ski/Snowboard Y	Bouldering	N
Ski/Snowboard Access Y	Bow Hunting	N I
Ski/Snowboard Egress Y	Camping	"
· · · · · · · · · · · · · · · · · · ·		
Biathlon N	Tent	
Dog Sledding N	RV	<u>N</u>
Ice Climbing N	Caving	N
Ice Fishing N	Climbing	N
Ice Skating N	Equestrian	<u></u>
MMSA	Commercial Packing	N
Access Point N	Packing	N
Egress Point N	Trail Riding	y
Nordic	Commercial Trail Riding	
Groomed, Fee Area N	Fall Color Viewing	$\frac{\ddot{\nabla}}{\nabla}$
· ·	_	<u>-</u>
Groomed, Public N	Fishing	
Ungroomed, Public Y	Lakes from Shore	
Pets	Streams/Creeks	
Area Y	Frisbee Golf	<u>N</u>
Walking Y	Hiking/Walking	
Snowmachine	Paved	N
Trail N	Unpaved	
	OHV	''
		
Snowplay		N
Fee Area N	Motorcycle	<u>N</u>
Public N	Pets	
Snowshoe	Area	Υ
Trail Y	Walking	Y
Open Area Y	Running	-
Vistas	Cross-Country	Y
Winter Camping N	Trail	·
Winter Hiking/Walking	Swimming Access	N
Groomed N	Vistas	Ÿ
4-Season Y	Wildflowers	Y
Workforce N	Workforce	NI I

FINANCE CONTROLLED CON

Photo #1 Notes Signage photo



Photo #2 Notes Condition photo



Photo #3 Notes Site photo



Photo #4 Notes Site photo

New MLTPA # 0027 Old MLTPA # 27 POINT NAME Mill City New MLTPA # 0028
Old MLTPA # 28

Point Location Old Mammoth Rd. at Mill City

USFS Route Designation # -

Documented By: John Wentworth **Date:** 11/2/06

Phone: (760) 934-3154 Email: johnwentworth@mltpa.org

Alt Phone: (760) 934-1279

CENEDAL	CHMMED	NOTES:
GENERAL	SUMMER	NOTES:
Summer Use N	Automobiles	Western terminus of Old Mammoth Rd. winter closure
Winter Use Y	Backcountry	
Urban Limit N	General Access Point N	
Parking Y	Biking	
Public Transport N	Unpaved N	
Signage Y	Paved N	
Bathroom N	Road N	
WINTER	Birding N	
Backcountry	Boating Access	
General Access Point Y	Motor N	
Kicker Zone Y	Non-Motor N	
Ski/Snowboard Y	Bouldering N	
Ski/Snowboard Access Y	Bow Hunting N	
Ski/Snowboard Egress Y	Camping	
Biathlon N	Tent N	
Dog Sledding N	RV N	
Ice Climbing N	Caving N	
Ice Fishing N	Climbing	
Ice Skating N	Equestrian	
MMSA	Commercial Packing N	
Access Point N	Packing N	
Egress Point N	Trail Riding N	
Nordic	Commercial Trail Riding N	
Groomed, Fee Area N	Fall Color Viewing N	
Groomed, Public N	Fishing	
Ungroomed, Public Y	Lakes from Shore N	
Pets	Streams/Creeks N	
Area Y	Frisbee Golf N	
Walking Y	Hiking/Walking	
Snowmachine	Paved N	
Trail N	Unpaved N	
Open Area N	OHV	
Snowplay	ATV N	
Fee Area N	Motorcycle N	
Public Y	Pets	
Snowshoe		
	Area N	
Trail Y	Walking N	
Open Area Y	Running	
Vistas Y	Cross-Country N	
Winter Camping N	Trail N	
Winter Hiking/Walking	Swimming Access N	
Groomed N	Vistas N	
4-Season Y	Wildflowers N	
Workforce N	Workforce N	



Photo #1 Notes Site photo



Photo #2 Notes Site photo




Photo #3 Notes Signage photo



Photo #4 Notes Signage photo

New MLTPA # 0028 Old MLTPA # 28 POINT NAME Twin Lakes parking lot New MLTPA # 0034
Old MLTPA # 34

Point Location Lake Mary Rd. at Twin Lakes, in parking lot

USFS Route Designation # —

Documented By: Randy Hall **Date:** 9/4/06

Phone: (760) 934-2400 Email: randyphotos@hotmail.com

GENERAL	SUMMER	NOTES:
Summer Use Y	Automobiles N	Limited parking, even when plowed in winter
Winter Use Y	Backcountry	
Urban Limit N	General Access Point N	
Parking Y	Biking	
Public Transport N	Unpaved Y	
Signage Y	Paved N	
Bathroom N	Road N	
WINTER	Birding Y	
Backcountry	Boating Access	
General Access Point N	Motor N	
Kicker Zone N	Non-Motor Y	
Ski/Snowboard N	Bouldering N	
Ski/Snowboard Access N	Bow Hunting N	
Ski/Snowboard Egress N	Camping	
Biathlon N	Tent N	
Dog Sledding N	RV N	
Ice Climbing N	Caving	
Ice Fishing N	Climbing N	
Ice Skating Y	Equestrian	
MMSA	Commercial Packing N	
Access Point N	Packing N	
Egress Point Y	Trail Riding N	
Nordic	Commercial Trail Riding N	
Groomed, Fee Area N	Fall Color Viewing Y	
Groomed, Public N	Fishing	
Ungroomed, Public N	Lakes from Shore Y	
Pets	Streams/Creeks Y	
Area N	Frisbee Golf N	
Walking N	Hiking/Walking	
Snowmachine	Paved Y	
Trail N	Unpaved Y	
Open Area N	OHV	
Snowplay	ATV N	
Fee Area N	Motorcycle N	
Public N	Pets	
Snowshoe	Area Y	
Trail N	Walking Y	
Open Area N	Running	
Vistas Y	Cross-Country Y	
Winter Camping N	Trail Y	
Winter Hiking/Walking	Swimming Access Y	
Groomed N	Vistas	
4-Season N	Wildflowers Y	
Workforce N	Workforce N	



Photo #1 Notes Site photo



Photo #2 Notes Signage photo



Photo #3 Notes Site photo



Photo #4 Notes Site photo



POINT NAME Lake Mary Rd. winter terminus New MLTPA # 0035
Old MLTPA # 35

Point Location Lake Mary Rd. winter terminus at gate

USFS Route Designation # -

Documented By: Randy Hall **Date:** 9/4/06

Phone: (760) 934-2400 Email: randyphotos@hotmail.com

GENERAL	SUMMER	NOTES:
Summer Use N	Automobiles N	Major access to Sherwins/Nordic trails
Winter Use Y	Backcountry	Limited parking
Urban Limit N	General Access Point N	
Parking Y	Biking	
Public Transport N	Unpaved N	
Signage Y	Paved N	
Bathroom N	Road N	
WINTER	Birding N	
Backcountry	Boating Access	
General Access Point Y	Motor N	
Kicker Zone N	Non-Motor N	
Ski/Snowboard Y	Bouldering N	
Ski/Snowboard Access Y	Bow Hunting N	
Ski/Snowboard Egress Y	Camping	
Biathlon N	Tent N	
Dog Sledding N	RV N	
Ice Climbing N	Caving N	
Ice Fishing Y	Climbing N	
Ice Skating Y	Equestrian	
MMSA	Commercial Packing N	
Access Point N	Packing N	
Egress Point N	Trail Riding N	
Nordic	Commercial Trail Riding N	
Groomed, Fee Area N	Fall Color Viewing N	
Groomed, Public Y	Fishing	
Ungroomed, Public Y	Lakes from Shore N	
Pets	Streams/Creeks N	
Area Y	Frisbee Golf N	
Walking Y	Hiking/Walking	
Snowmachine	Paved N	
Trail N	Unpaved N	
Open Area N	OHV	
Snowplay	ATV N	
Fee Area N	Motorcycle N	
Public Y	Pets	
Snowshoe	Area N	
Trail	Walking N	
Open Area Y	Running	
Vistas Y	Cross-Country N	
Winter Camping Y	Trail N	
Winter Hiking/Walking	Swimming Access N	
Groomed Y	Vistas N	
4-Season Y	Wildflowers N	
Workforce N	Workforce N	



Photo #1 Notes Site photo



Photo #2 Notes Site photo



Photo #3 Notes Site photo



Photo #4 Notes Signage photo

New MLTPA # 0035 Old MLTPA # 35 POINT NAME Tamarack Lodge New MLTPA # 0036
Old MLTPA # 36

Point Location Tamarack Lodge at Twin Lakes

USFS Route Designation # —

Documented By: Randy Hall **Date:** 9/4/06

Phone: (760) 934-2400 Email: randyphotos@hotmail.com

GENERAL	SUMMER	NOTES:
Summer Use Y	Automobiles N	Bathroom inside lodge
Winter Use Y	Backcountry	2
		Limited public transportation
Urban Limit N	General Access Point Y	
Parking Y	Biking	
Public Transport Y	Unpaved N	
Signage Y Bathroom Y	Paved Y Road Y	
Bathroom Y WINTER	Birding Y	
Backcountry	Boating Access	
General Access Point Y	Motor N	
Kicker Zone N	Non-Motor Y	
Ski/Snowboard Y	Bouldering N	
Ski/Snowboard Access Y	Bow Hunting N	
Ski/Snowboard Egress Y	Camping	
Biathlon N	· · ·	
	Tent Y RV Y	
Ice Climbing N Y	Caving N N Climbing N	
Ice Skating Y MMSA	Equestrian	
Access Point N	Commercial Packing N Packing N	
Egress Point Y	Trail Riding N	
Nordic	Commercial Trail Riding N	
Groomed, Fee Area Y	Fall Color Viewing Y	
Groomed, Public Y	Fishing	
Ungroomed, Public Y	Lakes from Shore Y	
Pets	Streams/Creeks Y	
	Frisbee Golf N	
Area Y Walking Y	Hiking/Walking	
Snowmachine	Paved Y	
Trail N	Unpaved Y	
Open Area N	OHV	
Snowplay	ATV N	
Fee Area N	Motorcycle N	
Public Y	Pets	
Snowshoe	Area Y	
Trail Y	Walking Y	
Open Area Y	Running	
Vistas	Cross-Country Y	
Winter Camping Y	Trail Y	
Winter Hiking/Walking	Swimming Access Y	
Groomed Y	Vistas	
4-Season Y	Wildflowers N	
Workforce N	Workforce N	



Photo #1 NotesCondition photo



Photo #2 Notes Signage photo



Photo #3 Notes Site photo



Photo #4 Notes Site photo

New MLTPA # 0036 Old MLTPA # 36 POINT NAME Sherwin Lakes trailhead New MLTPA # 0053
Old MLTPA # 53

Point Location Sherwin Lakes trailhead

USFS Route Designation # —

Documented By: April Mayhew **Date:** 9/13/06

Phone: (760) 743-5450 Email: april.mayhew@gmail.com

GENERAL	SUMMER NOTES:
Summer Use Y	Automobiles N
Winter Use N	Backcountry
Urban Limit N	General Access Point Y
Parking Y	Biking
Public Transport N	Unpaved N
Signage Y	Paved N
Bathroom Y	Road N
WINTER	Birding N
Backcountry	Boating Access
General Access Point N	Motor N
Kicker Zone N	Non-Motor N
Ski/Snowboard N	Bouldering N
Ski/Snowboard Access N	Bow Hunting N
Ski/Snowboard Egress N	Camping
Biathlon N	Tent Y
Dog Sledding N	RV N
Ice Climbing N	Caving N
Ice Fishing N	Climbing
Ice Skating N	Equestrian
MMSA	Commercial Packing N
Access Point N	Packing N
Egress Point N	Trail Riding N
Nordic	Commercial Trail Riding N
Groomed, Fee Area N	Fall Color Viewing N
Groomed, Public N	Fishing
Ungroomed, Public N	Lakes from Shore Y
Pets	Streams/Creeks Y
Area N	Frisbee Golf N
Walking N	Hiking/Walking
Snowmachine	Paved N
Trail N	Unpaved Y
Open Area N	OHV
Snowplay	ATV N
Fee Area N	Motorcycle N
Public N	Pets
Snowshoe	Area N
Trail N	Walking Y
Open Area N	Running
Vistas N	Cross-Country N
Winter Camping N	Trail Y
Winter Camping Winter Hiking/Walking	Swimming Access N
Groomed N	Vistas Y
4-Season N	Wildflowers Y
—	
Workforce N	Workforce N N



Photo #1 Notes Site photo



Photo #2 Notes Site photo



Photo #3 Notes Signage photo



Photo #4 Notes Signage photo

New MLTPA # 0053 Old MLTPA # 53 POINT NAME Mammoth Rock Trail at Sherwin New MLTPA # 0068
Creek Rd. Old MLTPA # 68

Point Location Mammoth Rock Trail, eastern terminus at

Sherwin Creek Rd.

USFS Route Designation #

Documented By: John Wentworth **Date:** 10/3/06

Phone: (760) 934-3154 Email: johnwentworth@mltpa.org

Alt Phone: (760) 934-1279

GENERAL	SUMMER NOTES:	
Summer Use Y	I	
Winter Use N	Automobiles N Backcountry	
Urban Limit N	· · · · · · · · · · · · · · · · · · ·	
	General Access Point Y	
Parking Y	Biking	
Public Transport N Signage Y	Unpaved Y	
Signage Y Bathroom N	Paved N	
WINTER	Road N N N	
Backcountry	Boating Access	
General Access Point N	Motor N	
Kicker Zone N	Non-Motor N	
Ski/Snowboard N	Bouldering N	
Ski/Snowboard Access N	Bow Hunting N	
Ski/Snowboard Egress N	Camping	
Biathlon N	Tent N	
Dog Sledding N	RV N	
Ice Climbing N	Caving	
Ice Fishing N	Climbing	
Ice Skating N	Equestrian	
MMSA	Commercial Packing N	
Access Point N	Packing N	
Egress Point N	Trail Riding Y	
Nordic Egress Point N		
Groomed, Fee Area N		
Groomed, Public N	Fall Color Viewing Fishing	
· · · · · · · · · · · · · · · · · · ·		
Ungroomed, Public N	Lakes from Shore N	
Pets	Streams/Creeks N	
Area N	Frisbee Golf N	
Walking N	Hiking/Walking	
Snowmachine	Paved N	
Trail N	Unpaved Y	
Open Area N	ону	
Snowplay	ATV N	
Fee Area N	Motorcycle N	
Public N	Pets	
Snowshoe	Area N	
Trail N	Walking Y	
Open Area N	Running	
Vistas N	Cross-Country N	
Winter Camping N	Trail Y	
Winter Hiking/Walking	Swimming Access N	
Groomed N	Vistas Y	
4-Season N	Wildflowers Y	
Workforce N	Workforce N	



Photo #1 Notes Site photo



Photo #2 Notes Site photo



Photo #3 Notes Condition photo



Photo #4 Notes Signage photo

New MLTPA # 0068 Old MLTPA #

68

POINT NAME Eastern terminus of Panorama New MLTPA # 0075
Vista trail at Old Mammoth Rd. Old MLTPA # 75

Point Location Eastern terminus of Panorama Vista trail at

Old Mammoth Rd.

USFS Route Designation #

Documented By: Randy Hall **Date:** 9/4/06

Phone: (760) 934-2400 Email: randyphotos@hotmail.com

GENERAL	SUMMER	NOTES:
	Automobiles N	
Summer Use Y Winter Use N	Backcountry	Need link between this and the start of the Mammoth Rock Trail
Urban Limit N	General Access Point N	II all
Parking Y	Biking	
Public Transport N	Unpaved Y	
Signage Y	Paved N	
Bathroom N	Road N	gps N37 37.123
<u>—</u>		
WINTER	Birding N	W118 59.741
Backcountry	Boating Access	
General Access Point N	Motor N	
Kicker Zone N	Non-Motor N	
Ski/Snowboard N	Bouldering N	
Ski/Snowboard Access N	Bow Hunting N	
Ski/Snowboard Egress N	Camping	
Biathlon N	Tent N	
Dog Sledding N	RV N	
Ice Climbing N	Caving N	
Ice Fishing N	Climbing N	
Ice Skating N	Equestrian	
MMSA	Commercial Packing N	
Access Point N Egress Point N	Packing N Trail Riding Y	
Nordic Egress Politic N	Commercial Trail Riding N	
Groomed, Fee Area N	Fall Color Viewing Y	
Groomed, Public N	Fishing	
Ungroomed, Public N	Lakes from Shore N	
Pets	Streams/Creeks N	
Area N	Frisbee Golf N	
Walking N	Hiking/Walking	
Snowmachine	Paved N	
Trail N	Unpaved Y	
Open Area N	OHV	
Snowplay	ATV N	
Fee Area N	Motorcycle N	
Public N	Pets	
Snowshoe	Area Y	
Trail N	Walking Y	
Open Area N	Running	
Vistas N	Cross-Country Y	
Winter Camping N	Trail Y	
Winter Hiking/Walking	Swimming Access N	
Groomed N	Vistas	
4-Season N	Wildflowers N	
Workforce N	Workforce N	



Photo #1 Notes Site photo



Photo #2 Notes Site photo



Photo #3 Notes Signage photo



Photo #4 Notes Condition photo

New MLTPA # Old MLTPA #

0075 75 POINT NAME Southwestern terminus of Mill St. New MLTPA # 0078
Old MLTPA # 78

Point Location Southwestern terminus of Mill St.

USFS Route Designation # -

Documented By: Evie Werthmann **Date:** 10/9/06

GENERAL	SUMMER	NOTES:
Summer Use Y	Automobiles	N Home being built at the end of Mill St.
Winter Use N	Backcountry	Tiome being built at the end of Pilli St.
Urban Limit N	General Access Point	N
Parking N	Biking	<u> </u>
Public Transport N	Unpaved	▼
Signage N	Paved	
Bathroom N	Road	
WINTER	Birding	N
Backcountry	Boating Access	
General Access Point N	Motor	N
Kicker Zone N	Non-Motor	
Ski/Snowboard N	Bouldering	N N
Ski/Snowboard Access N	Bow Hunting	N N
Ski/Snowboard Egress N	Camping	
Biathlon N	Tent	
Dog Sledding N	RV	N
· · · · · · · · · · · · · · · · · · ·		N
Ice Climbing N Ice Fishing N	Caving Climbing	
Ice Skating N	Equestrian	N
MMSA	Commercial Packing	
Access Point N	Packing	
Egress Point N	Trail Riding	
Nordic Egress Point N	Commercial Trail Riding	
	J	N
Groomed, Fee Area N	Fall Color Viewing	<u> </u>
Groomed, Public N	Fishing	
Ungroomed, Public N	Lakes from Shore	
Pets	Streams/Creeks	
Area N	Frisbee Golf	N
Walking N	Hiking/Walking	
Snowmachine	Paved	
Trail N	Unpaved	<u>Y</u>
Open Area N	ону	
Snowplay	ATV	N
Fee Area N	Motorcycle	N
Public N	Pets	
Snowshoe	Area	Y
Trail N	Walking	Υ
Open Area N	Running	
Vistas N	Cross-Country	Y
Winter Camping N	Trail	Υ
Winter Hiking/Walking	Swimming Access	N
Groomed N	Vistas	N
4-Season N	Wildflowers	N
Workforce N	Workforce	N



Photo #1 Notes Site photo



Photo #2 Notes Signage photo



Photo #3 Notes Site photo



Photo #4 Notes Site photo

New MLTPA # Old MLTPA # POINT NAME Intersection of Minaret Rd. and New MLTPA # 0079
Meadow Ln., north side Old MLTPA # 79

Point Location Intersection of Minaret Rd. and Meadow

Ln., north side

USFS Route Designation # -

Documented By: Pete Beck **Date:** 9/3/06

Phone: (760) 934-9332 Email: ffpbeck@yahoo.com

GENERAL	SUMMER	NOTES:
Summer Use Y	Automobiles N	Limited parking at side of road
Winter Use N	Backcountry	Posted as private property
Urban Limit N	General Access Point N	
Parking Y	Biking	
Public Transport N	Unpaved N	
Signage N	Paved N	
Bathroom N	Road N	
WINTER	Birding N	
Backcountry	Boating Access	
General Access Point N	Motor N	
Kicker Zone N	Non-Motor N	
Ski/Snowboard N	Bouldering N	
Ski/Snowboard Access N	Bow Hunting N	
Ski/Snowboard Egress N	Camping	
Biathlon N	Tent N	
Dog Sledding N	RV N	
Ice Climbing N	Caving N	
Ice Fishing N	Climbing	
Ice Skating N	Equestrian	
MMSA	Commercial Packing N	
Access Point N	Packing N	
Egress Point N	Trail Riding N	
Nordic	Commercial Trail Riding N	
Groomed, Fee Area N	Fall Color Viewing N	
Groomed, Public N	Fishing	
Ungroomed, Public N	Lakes from Shore N	
Pets	Streams/Creeks Y	
Area N	Frisbee Golf N	
Walking N	Hiking/Walking	
Snowmachine	Paved N	
Trail N	Unpaved Y	
Open Area N	OHV	
Snowplay	ATV N	
Fee Area N	Motorcycle N	
Public N	Pets	
Snowshoe	Area N	
Trail N	Walking N	
Open Area N	Running	
Vistas N	Cross-Country N	
Winter Camping N	Trail Y	
Winter Hiking/Walking	Swimming Access N	
Groomed N	Vistas Y	
4-Season N	Wildflowers Y	
Workforce N	Workforce N	



Photo #1 Notes Site photo



Photo #2 Notes Site photo



Photo #3 Notes Site photo



Photo #4 Notes Signage photo

New MLTPA # 0079 Old MLTPA # 79 POINT NAME Sherwins Ridge access at Lake New MLTPA # 0091
Mary Rd. Old MLTPA # 91

Point Location Sherwins Ridge access at Lake Mary Rd.

USFS Route Designation # -

Documented By: Randy Hall **Date:** 9/4/06

Phone: (760) 934-2400 Email: randyphotos@hotmail.com

GENERAL	SUMMER	OTES:
Summer Use Y	Automobiles N	5.125.
Winter Use Y	Backcountry	
Urban Limit N	General Access Point Y	
Parking N	Biking	
Public Transport N	Unpaved N	
Signage N	Paved N	
Bathroom N	Road N	
WINTER	Birding N	
Backcountry	Boating Access	
General Access Point Y	Motor N	
Kicker Zone Y	Non-Motor N	
Ski/Snowboard Y	Bouldering Y	
Ski/Snowboard Access Y	Bow Hunting N	
Ski/Snowboard Egress N	Camping	
Biathlon N	Tent N	
Dog Sledding N	RV N	
Ice Climbing N	Caving N	
Ice Fishing N	Climbing	
Ice Skating N	Equestrian	
MMSA	Commercial Packing N	
Access Point N	Packing N	
Egress Point N	Trail Riding N	
Nordic	Commercial Trail Riding N	
Groomed, Fee Area N	Fall Color Viewing Y	
Groomed, Public N	Fishing	
Ungroomed, Public N	Lakes from Shore N	
Pets	Streams/Creeks N	
Area Y	Frisbee Golf N	
Walking Y	Hiking/Walking	
Snowmachine	Paved N	
Trail N	Unpaved Y	
Open Area N	OHV	
Snowplay	ATV N	
Fee Area N	Motorcycle N	
Public N	Pets	
Snowshoe	Area Y	
Trail Y	Walking Y	
Open Area Y	Running	
Vistas Y	Cross-Country N	
Winter Camping Y	Trail N	
Winter Hiking/Walking	Swimming Access N	
Groomed N	Vistas Y	
4-Season Y	Wildflowers Y	
Workforce N	Workforce N	



Photo #1 Notes Site photo



Photo #2 Notes Site photo



Photo #3 Notes Site photo



Photo #4 Notes Site photo

0091 New MLTPA # Old MLTPA # 91

POINT NAME Southern terminus of Panorama New MLTPA # 0092 Dome trail at Old Mammoth Rd. Old MLTPA # 92

Point Location Southern terminus of Panorama Dome trail

at Old Mammoth Rd.

USFS Route Designation #

Documented By: Randy Hall **Date:** 9/4/06

Phone: (760) 934-2400 Email: randyphotos@hotmail.com

GENERAL	SUMMER	NOTES:		
Summer Use Y	Automobiles N	DO NOT CONFUSE WITH PANORAMA VISTA TRAIL (MTB		
Winter Use Y	Backcountry	TRAIL)		
Urban Limit N	General Access Point Y	Only signage	is on Lake Mary Rd.	
Parking N	Biking			
Public Transport N	Unpaved N	gps	N37 36.935	
Signage Y	Paved N		W119 00.108	
Bathroom N WINTER	Road N Birding Y			
	Boating Access			
General Access Point N	Motor N			
Kicker Zone Y	Non-Motor N			
Ski/Snowboard Y	Bouldering N			
Ski/Snowboard Access N	Bow Hunting N			
Ski/Snowboard Egress N	Camping			
Biathlon N	Tent N			
Dog Sledding N	RV N			
Ice Climbing N	Caving N			
Ice Fishing N	Climbing			
Ice Skating N	Equestrian			
MMSA	Commercial Packing N			
Access Point N	Packing N			
Egress Point N	Trail Riding N Commercial Trail Riding N			
Groomed, Fee Area N	Fall Color Viewing Y			
Groomed, Public N	Fishing			
Ungroomed, Public N	Lakes from Shore N			
Pets	Streams/Creeks N			
Area Y	Frisbee Golf N			
Walking Y	Hiking/Walking			
Snowmachine	Paved N			
Trail N	Unpaved Y			
Open Area N	ОНУ			
Snowplay	ATV N			
Fee Area N	Motorcycle N			
Public Y	Pets			
Snowshoe	Area Y			
Trail Y	Walking Y			
Open Area Y	Running			
Vistas Y	Cross-Country Y			
Winter Camping N	Trail Y			
Winter Hiking/Walking	Swimming Access N			
Groomed N	Vistas			
4-Season Y	Wildflowers N			
Workforce N	Workforce N			



Photo #1 Notes Site photo



Photo #2 Notes Site photo



Photo #3 Notes Site photo



Photo #4 Notes Condition photo

New MLTPA # Old MLTPA #

0092 92

POINT NAME Mammoth Rock Trail at Old New MLTPA # 0093 Mammoth Rd. Old MLTPA # 93

Point Location Mammoth Rock Trail at Old Mammoth Rd.

USFS Route Designation # —

Documented By: Randy Hall **Date:** 9/4/06

Phone: (760) 934-2400 Email: randyphotos@hotmail.com

GENERAL	SUMMER	NOTES:
Summer Use Y	Automobiles N	NOTES.
Winter Use N	Backcountry	Multi-use trail with signage, but not easy for a tourist to find
Urban Limit N	·	"Pseudo" entrance 200 yards up at logging road entrance
Parking Y	General Access Point Y Biking	Pseudo entrance 200 yards up at logging road entrance
Public Transport N	Unpaved Y	
Signage Y	Paved N	
Bathroom N	Road N	
WINTER	Birding N	
Backcountry	Boating Access	
General Access Point N	Motor N	
Kicker Zone N	Non-Motor N	
Ski/Snowboard N	Bouldering N	
Ski/Snowboard Access N	Bow Hunting N	
Ski/Snowboard Egress N	Camping	
Biathlon N	Tent N	
Dog Sledding N	RV N	
Ice Climbing N	Caving N	
Ice Fishing N	Climbing N	
Ice Skating N	Equestrian	
MMSA	Commercial Packing N	
Access Point N	Packing Y	
Egress Point N	Trail Riding Y	
Nordic	Commercial Trail Riding N	
Groomed, Fee Area N	Fall Color Viewing Y	
Groomed, Public N	Fishing	
Ungroomed, Public N	Lakes from Shore N	
Pets	Streams/Creeks N	
Area N	Frisbee Golf N	
Walking N	Hiking/Walking	
Snowmachine	Paved N	
Trail N	Unpaved Y	
Open Area N	ону	
Snowplay	ATV N	
Fee Area N	Motorcycle N	
Public N	Pets	
Snowshoe	Area Y	
Trail N	Walking Y	
Open Area N	Running	
Vistas	Cross-Country Y	
Winter Camping N	Trail Y	
Winter Hiking/Walking	Swimming Access N	
Groomed N	Vistas	
4-Season N	Wildflowers	
Workforce N	Workforce N	



Photo #1 Notes Site photo



Photo #2 Notes Site photo



Photo #3 Notes Site photo



Photo #4 Notes Signage photo

New MLTPA # 0093 Old MLTPA # 93 POINT NAME Sierra Meadows Ranch New MLTPA # 0098
Old MLTPA # 98

Point Location East of Sherwin Creek Rd., behind Sherwin's

Bar and Restaurant

USFS Route Designation # -

Documented By: John Wentworth **Date:** 11/1/06

Phone: (760) 934-3154 Email: johnwentworth@mltpa.org

Alt Phone: (760) 934-1279

GENERAL	SUMMER	NOTES:
Summer Use Y	Automobiles N	Significant equestrian staging area
Winter Use N	Backcountry	organicant equestrian staging area
Urban Limit N	General Access Point N	
Parking Y	Biking	
Public Transport N	Unpaved N	
Signage Y	Paved N	
Bathroom Y	Road N	
WINTER	Birding N	
Backcountry	Boating Access	
General Access Point N	Motor N	
Kicker Zone N	Non-Motor N	
Ski/Snowboard N	Bouldering N	
Ski/Snowboard Access N	Bow Hunting N	
Ski/Snowboard Egress N	Camping	
Biathlon N	Tent N	
Dog Sledding N	RV N	
Ice Climbing N	Caving N	
Ice Fishing N	Climbing N	
Ice Skating N	Equestrian	
MMSA	Commercial Packing Y	
Access Point N	Packing Y	
Egress Point N	Trail Riding Y	
Nordic	Commercial Trail Riding Y	
Groomed, Fee Area N	Fall Color Viewing N	
Groomed, Public N	Fishing	
Ungroomed, Public N	Lakes from Shore N	
Pets	Streams/Creeks N	
Area N	Frisbee Golf N	
Walking N	Hiking/Walking	
Snowmachine	Paved N	
Trail N	Unpaved N	
Open Area N	OHV	
Snowplay	ATV N	
Fee Area N	Motorcycle N	
Public N	Pets	
Snowshoe	Area N	
Trail N	Walking N	
Open Area N	Running	
Vistas N	Cross-Country N	
Winter Camping N	Trail N	
Winter Hiking/Walking	Swimming Access N	
Groomed N	Vistas N	
4-Season N	Wildflowers N	
Workforce N	Workforce N	



Photo #1 Notes Site photo



Photo #2 Notes Site photo



Photo #3 Notes Site photo



Photo #4 Notes Signage photo

New MLTPA # 0098 Old MLTPA # 98 POINT NAME Hidden Lake meadow New MLTPA # 0104
Old MLTPA # —

Point Location Northeast corner of Hidden Lake meadow,

just south of Snowcreek V

USFS Route Designation # -

Documented By: John Wentworth/Kim Stravers/Hans Ludwig **Date:** 8/18/06

Phone: (760) 934-3154 **Email:** kimstravers@mltpa.org

Alt Phone: (949) 632-7882

GENERAL	SUMMER	NOTES:
Summer Use Y		<u>N</u>
Winter Use N	Backcountry	<u>v</u>
Urban Limit N	General Access Point	<u> </u>
Parking Y	Biking	
Public Transport N	Unpaved	
Signage Y	Paved	
Bathroom N WINTER	Road Birding	
		<u>N</u>
Backcountry General Access Point N	Boating Access	N I
	Motor	
Kicker Zone N		<u>N</u>
Ski/Snowboard N	Bouldering	<u>N</u>
Ski/Snowboard Access N	Bow Hunting	<u>N</u>
Ski/Snowboard Egress N	Camping	¬
Biathlon N	Tent	
Dog Sledding N		<u>N</u>
Ice Climbing N	Caving	N
Ice Fishing N	Climbing	N
Ice Skating N	Equestrian	<u> </u>
MMSA	Commercial Packing	N
Access Point N	Packing	N
Egress Point N	Trail Riding	Υ
Nordic	Commercial Trail Riding	N
Groomed, Fee Area N	Fall Color Viewing	Υ
Groomed, Public N	Fishing	
Ungroomed, Public N	Lakes from Shore	N
Pets	Streams/Creeks	N
Area N	Frisbee Golf	N
Walking N	Hiking/Walking	-
Snowmachine	Paved	N
Trail N	Unpaved	
Open Area N	OHV	'
Snowplay	ATV	N I
Fee Area N	Motorcycle	
Public N	Pets	<u>" </u>
Snowshoe	Area	ਹ l
Trail N		v
	Walking	<u> </u>
Open Area N	Running	
Vistas N	*	N
Winter Camping N		<u>Y</u>
Winter Hiking/Walking	Swimming Access	Y
Groomed N	Vistas	Y
4-Season N	Wildflowers	Y
Workforce N	Workforce	N



Photo #1 Notes Signage photo



Photo #2 Notes Condition photo




Photo #3 Notes Condition photo



Photo #4 Notes Site photo

New MLTPA # 0104 Old MLTPA # — POINT NAME Western terminus of Connel St. New MLTPA # 0106
Old MLTPA # —

Point Location Western terminus of Connel St.

USFS Route Designation # -

 Documented By:
 Lee Aaker
 Date: 9/16/06

 Phone:
 (760) 914-2781
 Email: N/A

GENERAL	SUMMER	NOTES:
	Automobiles	
		Urban limit point only; roads dead-ends at Valentine
Winter Use Y	Backcountry	Reserve
Urban Limit Y	General Access Point	<u>N</u>
Parking N	Biking	
Public Transport N	Unpaved	
Signage N	Paved	
Bathroom N	Road	
WINTER	Birding	N
Backcountry	Boating Access	
General Access Point N	Motor	
Kicker Zone N	Non-Motor	N
Ski/Snowboard N	Bouldering	<u>N</u>
Ski/Snowboard Access N	Bow Hunting	N
Ski/Snowboard Egress N	Camping	
Biathlon N	Tent	N
Dog Sledding N	RV	N
Ice Climbing N	Caving	N
Ice Fishing N	Climbing	N
Ice Skating N	Equestrian	
MMSA	Commercial Packing	N
Access Point N	Packing	N
Egress Point N	Trail Riding	N
Nordic	Commercial Trail Riding	N
Groomed, Fee Area N	Fall Color Viewing	N
Groomed, Public N	Fishing	
Ungroomed, Public N	Lakes from Shore	N
Pets	Streams/Creeks	
Area N	Frisbee Golf	N
Walking N	Hiking/Walking	
Snowmachine	Paved	N
Trail N	Unpaved	
Open Area N	OHV	N
· · · · · · · · · · · · · · · · · · ·		
Snowplay	ATV	
Fee Area N	Motorcycle	<u>N</u>
Public N	Pets	
Snowshoe	Area	
Trail N	Walking	<u>N</u>
Open Area N	Running	
Vistas N	Cross-Country	N
Winter Camping N	Trail	<u>N</u>
Winter Hiking/Walking	Swimming Access	N
Groomed N	Vistas	N
4-Season N	Wildflowers	N
Workforce N	Workforce	N I



Photo #1 Notes Site photo



Photo #2 Notes Signage photo



Photo #3 Notes Site photo



Photo #4 Notes Site photo



0106 New MLTPA # Old MLTPA #

POINT NAME Old Mammoth Rd. at UGB, south of New MLTPA # 0107
Red Fir Road Old MLTPA # —

Point Location Old Mammoth Rd., southern exit point from

the UGB, just south of Red Fir Rd

USFS Route Designation # -

 Documented By:
 Lee Aaker
 Date: 9/16/06

 Phone:
 (760) 914-2781
 Email: N/A

GENERAL	SUMMER	NOTES:
Summer Use Y	Automobiles	N Urban limit point only
Winter Use Y	Backcountry	<u> </u>
Urban Limit Y	General Access Point	N
Parking N	Biking	
Public Transport N	Unpaved	N
Signage N	Paved	
Bathroom N	Road	N
WINTER	Birding	N
Backcountry	Boating Access	
General Access Point N	Motor	
Kicker Zone N	Non-Motor	
Ski/Snowboard N	Bouldering	N
Ski/Snowboard Access N	Bow Hunting	N
Ski/Snowboard Egress N	Camping	
Biathlon N	Tent	
Dog Sledding N	RV	N
Ice Climbing N	Caving	N
Ice Fishing N	Climbing	N
Ice Skating N	Equestrian	
MMSA	Commercial Packing	
Access Point N	Packing	
Egress Point N	Trail Riding	
Nordic	Commercial Trail Riding	
Groomed, Fee Area N	Fall Color Viewing	N
Groomed, Public N	Fishing	
Ungroomed, Public N	Lakes from Shore	
Pets	Streams/Creeks	
Area N	Frisbee Golf	N
Walking N	Hiking/Walking	
Snowmachine	Paved	
Trail N	Unpaved	N
Open Area N	OHV	
Snowplay	ATV	
Fee Area N	Motorcycle	<u>N</u>
Public N	Pets	
Snowshoe	Area	
Trail N	Walking	N
Open Area N	Running	
Vistas N Winter Camping N	Cross-Country Trail	
Winter Camping N	Swimming Access	
Groomed N	Vistas	N
4-Season N	Wildflowers	N
Workforce N	Workforce	N



Photo #1 Notes Site photo



Photo #2 Notes Site photo



Photo #3 Notes Site photo



Photo #4 Notes Site photo

New MLTPA # Old MLTPA # 0107

POINT NAME Fir St. at UGB New MLTPA # 0108
Old MLTPA # —

Point Location Fir St. at UGB

USFS Route Designation # -

 Documented By:
 Lee Aaker
 Date: 9/16/06

 Phone:
 (760) 914-2781
 Email: N/A

GENERAL	SUMMER	NOTES:
Summer Use Y	Automobiles	N Urban limit point only
Winter Use Y	Backcountry	<u> </u>
Urban Limit Y	General Access Point	N
Parking N	Biking	
Public Transport N	Unpaved	N
Signage N	Paved	
Bathroom N	Road	N
WINTER	Birding	N
Backcountry	Boating Access	
General Access Point N	Motor	
Kicker Zone N	Non-Motor	
Ski/Snowboard N	Bouldering	N
Ski/Snowboard Access N	Bow Hunting	N
Ski/Snowboard Egress N	Camping	
Biathlon N	Tent	
Dog Sledding N	RV	N
Ice Climbing N	Caving	N
Ice Fishing N	Climbing	N
Ice Skating N	Equestrian	
MMSA	Commercial Packing	
Access Point N	Packing	
Egress Point N	Trail Riding	
Nordic	Commercial Trail Riding	
Groomed, Fee Area N	Fall Color Viewing	N
Groomed, Public N	Fishing	
Ungroomed, Public N	Lakes from Shore	
Pets	Streams/Creeks	
Area N	Frisbee Golf	N
Walking N	Hiking/Walking	
Snowmachine	Paved	
Trail N	Unpaved	N
Open Area N	OHV	
Snowplay	ATV	
Fee Area N	Motorcycle	<u>N</u>
Public N	Pets	
Snowshoe	Area	
Trail N	Walking	N
Open Area N	Running	
Vistas N Winter Camping N	Cross-Country Trail	
Winter Camping N	Swimming Access	
Groomed N	Vistas	N
4-Season N	Wildflowers	N
Workforce N	Workforce	N



Photo #1 Notes Site photo



Photo #2 Notes Site photo



Photo #3 Notes Site photo



Photo #4 Notes Site photo

New MLTPA # 0108 Old MLTPA # - POINT NAME La Verne St. at UGB New MLTPA # 0109
Old MLTPA # —

Point Location Western end of La Verne St. at UGB

USFS Route Designation # —

 Documented By:
 Lee Aaker
 Date: 9/16/06

 Phone:
 (760) 914-2781
 Email: N/A

GENERAL	SUMMER	NOTES:
Summer Use Y	Automobiles	N Urban limit point only
Winter Use Y	Backcountry	<u> </u>
Urban Limit Y	General Access Point	N
Parking N	Biking	
Public Transport N	Unpaved	N
Signage N	Paved	
Bathroom N	Road	N
WINTER	Birding	N
Backcountry	Boating Access	
General Access Point N	Motor	
Kicker Zone N	Non-Motor	
Ski/Snowboard N	Bouldering	N
Ski/Snowboard Access N	Bow Hunting	N
Ski/Snowboard Egress N	Camping	
Biathlon N	Tent	
Dog Sledding N	RV	N
Ice Climbing N	Caving	N
Ice Fishing N	Climbing	N
Ice Skating N	Equestrian	
MMSA	Commercial Packing	
Access Point N	Packing	
Egress Point N	Trail Riding	
Nordic	Commercial Trail Riding	
Groomed, Fee Area N	Fall Color Viewing	N
Groomed, Public N	Fishing	
Ungroomed, Public N	Lakes from Shore	
Pets	Streams/Creeks	
Area N	Frisbee Golf	N
Walking N	Hiking/Walking	
Snowmachine	Paved	
Trail N	Unpaved	N
Open Area N	OHV	
Snowplay	ATV	
Fee Area N	Motorcycle	<u>N</u>
Public N	Pets	
Snowshoe	Area	
Trail N	Walking	N
Open Area N	Running	
Vistas N Winter Camping N	Cross-Country Trail	
Winter Camping N	Swimming Access	
Groomed N	Vistas	N
4-Season N	Wildflowers	N
Workforce N	Workforce	N



Photo #1 Notes Site photo



Photo #2 Notes Site photo



Photo #3 Notes Site photo



Photo #4 Notes Site photo

New MLTPA # 0109 Old MLTPA # — POINT NAME Southern terminus of Benz Way New MLTPA # 0110
Old MLTPA # —

Point Location Southern terminus of Benz Way

USFS Route Designation # —

 Documented By:
 Lee Aaker
 Date: 9/16/06

 Phone:
 (760) 914-2781
 Email: N/A

GENERAL	SUMMER	NOTES:
Summer Use Y	Automobiles	No street signs at Benz
		No street signs at Denz
	Backcountry	
Urban Limit Y	General Access Point	<u>Y</u>
Parking N	Biking	
Public Transport N	Unpaved	N
Signage Y	Paved	N
Bathroom N	Road	
WINTER	Birding	N
Backcountry	Boating Access	
General Access Point Y	Motor	N
Kicker Zone N	Non-Motor	<u>N</u>
Ski/Snowboard N	Bouldering	<u>N</u>
Ski/Snowboard Access N	Bow Hunting	N
Ski/Snowboard Egress N	Camping	<u> </u>
Biathlon N	Tent	N
Dog Sledding N	RV	N
Ice Climbing N	Caving	N
Ice Fishing N	Climbing	<u>N</u>
Ice Skating N	Equestrian	
MMSA	Commercial Packing	N
Access Point N	Packing	N
Egress Point N	Trail Riding	N
Nordic	Commercial Trail Riding	N
Groomed, Fee Area N	Fall Color Viewing	N
	_	
Groomed, Public N	Fishing	
Ungroomed, Public Y	Lakes from Shore	
Pets	Streams/Creeks	N
Area Y	Frisbee Golf	N
Walking Y	Hiking/Walking	_
Snowmachine 5	Paved	N
 -		
Trail Y	Unpaved	<u> </u>
Open Area Y	ону	<u> </u>
Snowplay	ATV	N
Fee Area N	Motorcycle	N
Public N	Pets	_
Snowshoe	Area	Y
Trail	Walking	
		'
Open Area Y	Running	
Vistas N	Cross-Country	Y
Winter Camping N	Trail	<u>Y</u>
Winter Hiking/Walkin <u>g</u>	Swimming Access	N
Groomed N	Vistas	N
4-Season Y	Wildflowers	N
Workforce N	Workforce	N



Photo #1 Notes Signage photo



Photo #2 Notes Site photo



Photo #3 Notes Site photo



Photo #4 Notes Signage photo

New MLTPA # Old MLTPA # 0110

POINT NAME Panorama Vista Trail at Lake New MLTPA # 0119
Mary Rd. Old MLTPA # —

Point Location Panorama Vista Trail at Lake Mary Rd.

USFS Route Designation # —

Documented By: Randy Hall **Date:** 9/2/06

Phone: (760) 934-2400 Email: randyphotos@hotmail.com

CENEDAL	CUMMED	NOTES:
GENERAL	SUMMER	NOTES:
Summer Use Y	Automobiles N	Entrance/exit to and from Panorama Vista trail
Winter Use N	Backcountry	High traffic zone very close to entrance/exit
Urban Limit N	General Access Point N	ana N27 27 260
Parking N	Biking	gps N37 37.260
Public Transport N	Unpaved Y	W119 00.280
Signage Y	Paved N	W113 00.200
Bathroom N	Road N	
WINTER	Birding N	
Backcountry	Boating Access	
General Access Point N	Motor N	
Kicker Zone N	Non-Motor N	
Ski/Snowboard N	Bouldering N	
Ski/Snowboard Access N	Bow Hunting N	
Ski/Snowboard Egress N	Camping	
Biathlon N	Tent N	
Dog Sledding N	RV N	
Ice Climbing N	Caving N	
Ice Fishing N	Climbing	
Ice Skating N	Equestrian	
MMSA	Commercial Packing N	
Access Point N	Packing N	
Egress Point N	Trail Riding N	
Nordic	Commercial Trail Riding N	
Groomed, Fee Area N	Fall Color Viewing N	
Groomed, Public N	Fishing	
Ungroomed, Public N	Lakes from Shore N	
Pets	Streams/Creeks N	
Area N	Frisbee Golf N	
Walking N	Hiking/Walking	
Snowmachine	Paved N	
Trail N	Unpaved Y	
Open Area N	OHV	
Snowplay	ATV N	
Fee Area N	Motorcycle N	
Public N	Pets	
Snowshoe	Area Y	
Trail N	Walking Y	
Open Area N	Running Cross-Country Y	
Winter Camping N	Trail Y	
Winter Camping N	Swimming Access N	
Groomed N	Vistas N	
4-Season N	Wildflowers	
Workforce N	Workforce N	



Photo #1 Notes Site photo



Photo #2 Notes Site photo



Photo #3 Notes Site/signage photo



Photo #4 Notes Site photo

New MLTPA #
Old MLTPA #

0119

POINT NAME Panorama Dome Trail at Lake New MLTPA # 0120
Mary Rd. Old MLTPA # —

Point Location Panorama Dome Trail at Lake Mary Rd.

USFS Route Designation # -

Documented By: Randy Hall **Date:** 9/2/06

Phone: (760) 934-2400 Email: randyphotos@hotmail.com

		I
GENERAL	SUMMER	NOTES:
Summer Use Y	Automobiles N	
Winter Use N	Backcountry	
Urban Limit N	General Access Point N	
Parking N	Biking	
Public Transport N	Unpaved N	
Signage N	Paved N	
Bathroom N	Road N	
WINTER	Birding N	gps N37 37.251
Backcountry	Boating Access	W119 00.278
General Access Point N	Motor N	
Kicker Zone N	Non-Motor N	
Ski/Snowboard N	Bouldering N	
Ski/Snowboard Access N	Bow Hunting N	
Ski/Snowboard Egress N	Camping	
Biathlon N	Tent N	
Dog Sledding N	RV N	
Ice Climbing N	Caving N	
Ice Fishing N	Climbing	
Ice Skating N	Equestrian	
MMSA	Commercial Packing N	
Access Point N	Packing N	
Egress Point N	Trail Riding N	
Nordic	Commercial Trail Riding N	
Groomed, Fee Area N	Fall Color Viewing Y	
Groomed, Public N	Fishing	
Ungroomed, Public N	Lakes from Shore N	
Pets	Streams/Creeks N	
Area N	Frisbee Golf N	
Walking N	Hiking/Walking	
Snowmachine	Paved N	
Trail N	Unpaved Y	
Open Area N	OHV	
Snowplay	ATV N	
Fee Area N	Motorcycle N	
Public N	Pets	
Snowshoe	Area Y	
Trail N	Walking Y	
Open Area N	Running	
Vistas N	Cross-Country Y	
Winter Camping N	Trail Y	
Winter Hiking/Walking	Swimming Access N	
Groomed N	Vistas	
4-Season N	Wildflowers Y	
Workforce N	Workforce N	
WOLKIOICE IN	MOLKIOICE	



Photo #1 Notes Site photo



Photo #2 Notes Signage photo



Photo #3 Notes Signage photo



Photo #4 NotesCondition/site photo

New MLTPA # Old MLTPA #

0120

POINT NAME MLTS Main Path Viewpoint New MLTPA # 0128
Old MLTPA # —

Point Location Viewpoint on MLTS Main Path; southeast

area of Main Path at viewpoint

USFS Route Designation # -

Documented By: Aris Cox **Date:** 9/15/06

Phone: (925) 348-3521 **Email:** acox@spyder.com

GENERAL	SUMMER	NOTES:
	_	
Summer Use Y	_	N
Winter Use N	Backcountry	
Urban Limit N	General Access Point	<u>N</u>
Parking N	Biking	
Public Transport N	Unpaved	N
Signage Y	Paved	Υ
Bathroom N	Road	N
WINTER	Birding	N
Backcountry	Boating Access	-
General Access Point N	Motor	N I
Kicker Zone N		N
Ski/Snowboard N	Bouldering	N
Ski/Snowboard Access N	Bow Hunting	`` N
		<u>N</u>
. ,	Camping [
Biathlon N	Tent	
Dog Sledding N		<u>N</u>
Ice Climbing N	Caving	N
Ice Fishing N	Climbing	<u>N</u>
Ice Skating N	Equestrian	
MMSA	Commercial Packing	N
Access Point N	Packing	N
Egress Point N	Trail Riding	N
Nordic	Commercial Trail Riding	N
Groomed, Fee Area N	Fall Color Viewing	<u>N</u>
Groomed, Public N	Fishing	
Ungroomed, Public N	Lakes from Shore	<u>N</u>
Pets	Streams/Creeks	
	Frisbee Golf	N
Area N		<u>N</u>
Walking N	Hiking/Walking	-
Snowmachine	Paved	Y
Trail N	Unpaved	N
Open Area N	OHV	
Snowplay	ATV	N
Fee Area N	Motorcycle	N
Public N	Pets	
Snowshoe	Area	N
Trail N	Walking	
Open Area N	Running	'
Vistas N		<u>v</u>
Winter Camping N	Cross-Country Trail	
Winter Camping Nathing	Swimming Access	N
	_	
Groomed N	Vistas	Y
4-Season N	Wildflowers	N
Workforce N	Workforce	N I



Photo #1 Notes Site photo



Photo #2 Notes Signage photo



Photo #3 Notes Site photo

Photo #4 Notes

New MLTPA # 0128 Old MLTPA # - POINT NAME Mammoth Creek Rd. at Old New MLTPA # 0134
Mammoth Rd., UGB Old MLTPA # —

Point Location Mammoth Creek Rd. at Old Mammoth Rd.,

UGB

USFS Route Designation #

Documented By: Greg Hadfield **Date:** 9/22/06

Phone: (760) 709-1255 Email: greghad@gmail.com

CENEDAL	CUMMED	NOTES:
GENERAL	SUMMER	NOTES:
Summer Use Y	Automobiles	N Urban limit point only
Winter Use Y	Backcountry	
Urban Limit Y	General Access Point	<u>N</u>
Parking N	Biking	_
Public Transport N	Unpaved	
Signage N	Paved	
Bathroom N	Road	
WINTER	Birding	N
Backcountry	Boating Access	_
General Access Point N	Motor	
Kicker Zone N	Non-Motor	<u>N</u>
Ski/Snowboard N	Bouldering	<u>N</u>
Ski/Snowboard Access N	Bow Hunting	<u>N</u>
Ski/Snowboard Egress N	Camping	_
Biathlon N	Tent	N
Dog Sledding N	RV	N
Ice Climbing N	Caving	N
Ice Fishing N	Climbing	N
Ice Skating N	Equestrian	-
MMSA	Commercial Packing	N
Access Point N	Packing	N
Egress Point N	Trail Riding	N
Nordic	Commercial Trail Riding	N
Groomed, Fee Area N	Fall Color Viewing	N
Groomed, Public N	Fishing	
Ungroomed, Public N	Lakes from Shore	N
Pets	Streams/Creeks	
Area N	Frisbee Golf	N
Walking N	Hiking/Walking	
Snowmachine	Paved	N
Trail N		
	Unpaved	<u> </u>
Open Area N	OHV	
Snowplay	ATV	
Fee Area N	Motorcycle	<u> N </u>
Public N	Pets	
Snowshoe	Area	
Trail N	Walking	<u>N</u>
Open Area N	Running	
Vistas N	Cross-Country	N
Winter Camping N	Trail	<u>N</u>
Winter Hiking/Walking	Swimming Access	N .
Groomed N	Vistas	N
4-Season N	Wildflowers	N
Workforce N	Workforce	N



Photo #1 Notes Site photo



Photo #2 Notes Site photo



Photo #3 Notes Site photo



Photo #4 Notes Site photo

New MLTPA # 0134 Old MLTPA # — POINT NAME Sherwin Creek Rd. near Old New MLTPA # 0135

Mammoth Rd., UGB Old MLTPA # —

Point Location Sherwin Creek Rd. near Old Mammoth Rd.,

UGB

USFS Route Designation #

Documented By: Greg Hadfield **Date:** 9/22/06

Phone: (760) 709-1255 Email: greghad@gmail.com

GENERAL	SUMMER	NOTES:
Summer Use Y	Automobiles	N
Winter Use Y	Backcountry	Urban limit point only
Urban Limit Y	General Access Point	<u>N</u>
Parking N	Biking	_
Public Transport N	Unpaved	
Signage N	Paved	
Bathroom N	Road	
WINTER	Birding	N
General Access Point N	Boating Access Motor	. N
Kicker Zone N	Non-Motor	
Ski/Snowboard N	Bouldering	N I
Ski/Snowboard Access N	Bow Hunting	HN I
Ski/Snowboard Egress N	Camping	
Biathlon N	Tent	N
Dog Sledding N	RV	
Ice Climbing N	Caving	N I
Ice Fishing N	Climbing	I N
Ice Skating N	Equestrian	
MMSA	Commercial Packing	N
Access Point N	Packing	
Egress Point N	Trail Riding	
Nordic	Commercial Trail Riding	N
Groomed, Fee Area N	Fall Color Viewing	N
Groomed, Public N	Fishing	
Ungroomed, Public N	Lakes from Shore	
Pets	Streams/Creeks	
Area N	Frisbee Golf	N
Walking N	Hiking/Walking	
Snowmachine	Paved	
Trail N	Unpaved	N
Open Area N	OHV	
Snowplay	ATV	
Fee Area N	Motorcycle	LN
Public N	Pets	
Snowshoe Trail N	Area Walking	
Open Area N	Running	IN
Vistas N	Cross-Country	N
Winter Camping N	-	
Winter Hiking/Walking	Swimming Access	N
Groomed N	Vistas	N
4-Season N	Wildflowers	N
Workforce N	Workforce	N



Photo #1 Notes Site photo



Photo #2 Notes Site photo



Photo #3 Notes Site photo



Photo #4 Notes Site photo

New MLTPA # 0135 Old MLTPA # — POINT NAME Snowcreek V between units 747 New MLTPA # 0136 and 748 Old MLTPA # —

Point Location Snowcreek V between units 747 and 748

USFS Route Designation # -

Documented By: Greg Hadfield **Date:** 9/24/06

Phone: (760) 709-1255 Email: greghad@gmail.com

GENERAL	SUMMER	NOTES:
Summer Use Y	Automobiles	N Corner house west of row that faces due south (runs
Winter Use Y	Backcountry	east)
Urban Limit Y	General Access Point	Y Parking limited, and only in summer
Parking Y	Biking	Private property
J	Unpaved	
•	•	
Signage N	Paved	
Bathroom N	Road	
WINTER	Birding	N
Backcountry	Boating Access	_
General Access Point Y	Motor	N
Kicker Zone N	Non-Motor	N
Ski/Snowboard Y	Bouldering	N
Ski/Snowboard Access Y	Bow Hunting	N
Ski/Snowboard Egress Y	Camping	
Biathlon N	Tent	N
Dog Sledding N	RV	N
Ice Climbing N	Caving	N
Ice Fishing N	Climbing	<u>N</u>
Ice Skating N	Equestrian	
MMSA	Commercial Packing	N
Access Point N	Packing	N
Egress Point N	Trail Riding	N
Nordic	Commercial Trail Riding	N
Groomed, Fee Area N	Fall Color Viewing	Υ
Groomed, Public N	Fishing	
Ungroomed, Public Y	Lakes from Shore	N
Pets	Streams/Creeks	
Area Y	Frisbee Golf	N
Walking Y	Hiking/Walking	<u></u>
~ 	J. J	
Snowmachine	Paved	
Trail N	Unpaved	<u>Y</u>
Open Area N	OHV	
Snowplay	ATV	N
Fee Area N	Motorcycle	N N
Public N	Pets	_
Snowshoe	Area	<u> </u>
Trail N	Walking	
Open Area Y	Running	
Vistas Y	Cross-Country	v i
	•	Y
Winter Camping N	Trail	<u> </u>
Winter Hiking/Walking	Swimming Access	N
Groomed N	Vistas	Y
4-Season Y	Wildflowers	Y
Workforce N	Workforce	N



Photo #1 Notes Site photo



Photo #2 Notes Site photo



Photo #3 Notes Site photo



Photo #4 Notes Site photo

New MLTPA # 0136 Old MLTPA # — POINT NAME Tamarack St. at UGB New MLTPA # 0137
Old MLTPA # —

Point Location Tamarack St. at UGB (access to Hidden

Lake)

USFS Route Designation # -

Documented By: Greg Hadfield **Date:** 9/24/06

Phone: (760) 709-1255 Email: greghad@gmail.com

GENERAL	SUMMER	NOTES:
Summer Use Y	Automobiles	N Private property
Winter Use Y	Backcountry	Due east of The Bluffs, on the fence line
Urban Limit Y	General Access Point	Υ
Parking N	Biking	
Public Transport N	Unpaved	Υ
Signage Y	Paved	N
Bathroom N	Road	N
WINTER	Birding	N
Backcountry	Boating Access	_
General Access Point Y	Motor	N
Kicker Zone N	Non-Motor	<u>N</u>
Ski/Snowboard Y	Bouldering	<u>N</u>
Ski/Snowboard Access Y	Bow Hunting	N
Ski/Snowboard Egress Y	Camping	
Biathlon N	Tent	N
Dog Sledding N	RV	N
Ice Climbing N	Caving	N
Ice Fishing N	Climbing	N
Ice Skating N	Equestrian	
MMSA	Commercial Packing	N
Access Point N	Packing	
Egress Point N	Trail Riding	Υ
Nordic	Commercial Trail Riding	N
Groomed, Fee Area N	Fall Color Viewing	Υ
Groomed, Public N	Fishing	
Ungroomed, Public Y	Lakes from Shore	N
Pets	Streams/Creeks	N
Area Y	Frisbee Golf	N
Walking Y	Hiking/Walking	
Snowmachine	Paved	N
Trail N	Unpaved	Υ
Open Area Y	OHV	
Snowplay	ATV	N
Fee Area N	Motorcycle	N
Public N	Pets	
Snowshoe	Area	Y
Trail N	Walking	Υ
Open Area Y	Running	-
Vistas Y	Cross-Country	Y
Winter Camping N	Trail	Υ
Winter Hiking/Walking	Swimming Access	Υ
Groomed N	Vistas	Y
4-Season Y	Wildflowers	Υ
Workforce N	Workforce	N



Photo #1 Notes Site photo



Photo #2 Notes Site photo



Photo #3 Notes Site photo



Photo #4 Notes Site photo



New MLTPA # 0137 Old MLTPA #

POINT NAME Red Fir Rd. East at Old Mammoth New MLTPA # 0141 Rd. Old MLTPA # —

Point Location Red Fir Rd. East at Old Mammoth Rd.

USFS Route Designation # —

Documented By: Evie Werthmann **Date:** 10/9/06

GENERAL	SUMMER	NOTES:
Summer Use Y	Automobiles	N
Winter Use Y	Backcountry	Urban limit point only; dead-ends into Valentine Reserve
Urban Limit Y	General Access Point	N
Parking N	Biking	
Public Transport N	Unpaved	N
Signage N	Paved	N
Bathroom N	Road	N
WINTER	Birding	N
Backcountry	Boating Access	
General Access Point N	Motor	N
Kicker Zone N	Non-Motor	N
Ski/Snowboard N	Bouldering	N
Ski/Snowboard Access N	Bow Hunting	N
Ski/Snowboard Egress N	Camping	
Biathlon N	Tent	N
Dog Sledding N	RV	N
Ice Climbing N	Caving	N
Ice Fishing N	Climbing	N
Ice Skating N	Equestrian	
MMSA	Commercial Packing	N
Access Point N	Packing	N
Egress Point N	Trail Riding	N
Nordic	Commercial Trail Riding	N
Groomed, Fee Area N	Fall Color Viewing	N
Groomed, Public N	Fishing	
Ungroomed, Public N	Lakes from Shore	N
Pets	Streams/Creeks	N
Area N	Frisbee Golf	N
Walking N	Hiking/Walking	
Snowmachine	Paved	N
Trail N	Unpaved	N
Open Area N	OHV	_
Snowplay	ATV	N
Fee Area N	Motorcycle	N
Public N	Pets	
Snowshoe	Area	N
Trail N	Walking	N
Open Area N	Running	
Vistas N	Cross-Country	N
Winter Camping N	Trail	N
Winter Hiking/Walking	Swimming Access	N
Groomed N	Vistas	N
4-Season N	Wildflowers	N
Workforce N	Workforce	N



Photo #1 Notes Signage photo



Photo #2 Notes Site photo



Photo #3 Notes Site photo



Photo #4 Notes Signage photo

New MLTPA # 0141 Old MLTPA # - POINT NAME Red Fir Rd. West at Old Mammoth New MLTPA # 0142 Rd. Old MLTPA # —

Point Location Red Fir Rd. West at Old Mammoth Rd.

USFS Route Designation # -

Documented By: Evie Werthmann **Date:** 10/9/06

GENERAL	SUMMER	NOTES:
Summer Use Y	Automobiles	N
Winter Use Y	Backcountry	Urban limit point only; dead-ends into Valentine Reserve
Urban Limit Y	General Access Point	
Parking N	Biking	"
Public Transport N	Unpaved	N
• 1 1		
Signage N	Paved	
Bathroom N	Road	
WINTER	Birding	N
Backcountry	Boating Access	_
General Access Point N	Motor	
Kicker Zone N	Non-Motor	N
Ski/Snowboard N	Bouldering	N
Ski/Snowboard Access N	Bow Hunting	N
Ski/Snowboard Egress N	Camping	
Biathlon N	Tent	N
Dog Sledding N	RV	N
_		
Ice Climbing N	Caving	N
Ice Fishing N	Climbing	N
Ice Skating N	Equestrian	_
MMSA	Commercial Packing	
Access Point N	Packing	N
Egress Point N	Trail Riding	N
Nordic	Commercial Trail Riding	N N
Groomed, Fee Area N	Fall Color Viewing	N
Groomed, Public N	Fishing	
Ungroomed, Public N	Lakes from Shore	N
Pets	Streams/Creeks	N
Area N	Frisbee Golf	N
Walking N	Hiking/Walking	_
Snowmachine	Paved	N
Trail N	Unpaved	N N
Open Area N	OHV	
Snowplay	ATV	N
Fee Area N	Motorcycle	
		
Public N	Pets	
Snowshoe	Area	
Trail N	Walking	N
Open Area N	Running	
Vistas N	Cross-Country	N
Winter Camping N	Trail	N
Winter Hiking/Walking	Swimming Access	N
Groomed N	Vistas	N I
4-Season N	Wildflowers	N
		
Workforce N	Workforce	N I



Photo #1 Notes Signage photo



Photo #2 Notes Site photo



Photo #3 Notes Site photo



Photo #4 Notes Site photo

New MLTPA # Old MLTPA # POINT NAME Winter terminus of Sherwin Creek New MLTPA # 0151
Rd. Old MLTPA # —

Point Location Winter terminus of Sherwin Creek Rd.

USFS Route Designation #

Documented By: John Wentworth **Date:** 12/8/06

Phone: (760) 934-3154 Email: johnwentworth@mltpa.org

Alt Phone: (760) 934-1279

OFNED A I	SUMMED NOTES	-
GENERAL	SUMMER NOTES:	
Summer Use N	Automobiles N	
Winter Use Y	Backcountry	
Urban Limit N	General Access Point N	
Parking Y	Biking	
Public Transport N	Unpaved N	
Signage Y	Paved N	
Bathroom N	Road N	
WINTER	Birding N	
Backcountry	Boating Access	
General Access Point Y	Motor N	
Kicker Zone Y	Non-Motor N	
Ski/Snowboard N	Bouldering N	
Ski/Snowboard Access Y	Bow Hunting N	
Ski/Snowboard Egress Y	Camping	
Biathlon N	Tent N	
Dog Sledding Y	RV N	
Ice Climbing N	Caving N N	
Ice Fishing N	Climbing N	
Ice Skating N	Equestrian	
MMSA	Commercial Packing N	
Access Point N	Packing N	
Egress Point N	Trail Riding N	
Nordic	Commercial Trail Riding N	
Groomed, Fee Area N	Fall Color Viewing N	
Groomed, Public N	Fishing	
Ungroomed, Public Y	Lakes from Shore N	
Pets	Streams/Creeks N	
Area Y	Frisbee Golf N	
Walking Y	Hiking/Walking	
Snowmachine	Paved N	
Trail Y	Unpaved N	
Open Area Y	OHV	
Snowplay	ATV N	
Fee Area N	Motorcycle N	
Public Y	Pets	
Snowshoe	Area N	
Trail	Walking N	
Open Area Y	Running	
Vistas	Cross-Country N	
Winter Camping Y	Trail N	
Winter Hiking/Walking	Swimming Access N	
Groomed N	Vistas N	
4-Season N	Wildflowers N	
—		
Workforce N	Workforce N	



Photo #1 Notes Site photo



Photo #2 Notes Signage photo



Photo #3 Notes Condition photo



Photo #4 Notes Site photo

New MLTPA # 0151 Old MLTPA # - POINT NAME MLTS Main Path at Mammoth New MLTPA # 0152

Creek Park Old MLTPA # —

Point Location Northern terminus of MLTS Main Path at

Mammoth Creek Park

USFS Route Designation # -

Documented By: Sharon and Malcolm Clark **Date:** 9/22/06

Phone: (760) 924-5639 Email: srclark@npgcable.com

GENERAL	SUMMER	NOTES:
Summer Use Y	Automobiles	N Summer Trolley line terminus
Winter Use N	Backcountry	
Urban Limit N	General Access Point	N
Parking Y	Biking	
Public Transport Y	Unpaved	
Signage Y	Paved	
Bathroom Y	Road	
WINTER	Birding	<u> N </u>
Backcountry	Boating Access	
General Access Point N Kicker Zone N	Motor Non-Motor	
Ski/Snowboard N	Bouldering	N
Ski/Snowboard Access N	Bow Hunting	
Ski/Snowboard Egress N	Camping	
Biathlon N	• -	
Dog Sledding N	Tent RV	N N
Ice Climbing N	Caving	N
Ice Fishing N	Climbing	N N
Ice Skating N	Equestrian	<mark>쁘</mark>
MMSA	Commercial Packing	N
Access Point N	Packing	
Egress Point N	Trail Riding	
Nordic	Commercial Trail Riding	
Groomed, Fee Area N	Fall Color Viewing	N
Groomed, Public N	Fishing	
Ungroomed, Public N	Lakes from Shore	N
Pets	Streams/Creeks	N
Area N	Frisbee Golf	N
Walking N	Hiking/Walking	_
Snowmachine	Paved	Y
Trail N	Unpaved	N
Open Area N	ону	_
Snowplay	ATV	N
Fee Area N	Motorcycle	N
Public N	Pets	
Snowshoe	Area	
Trail N	Walking	<u> </u>
Open Area N Vistas	Running Cross-Country	
Vistas N Winter Camping N	Cross-Country Trail	Y N
Winter Camping N	Swimming Access	N
Groomed N	Vistas	N
4-Season N	Wildflowers	N
—		
Workforce N	Workforce	N



Photo #1 Notes Site photo



Photo #2 Notes Site photo



Photo #3 Notes Site photo



Photo #4 Notes Signage photo

New MLTPA # 0152 Old MLTPA # - POINT NAME MLTS Main Path western terminus New MLTPA # 0153 parallel to Old Mammoth Rd. Old MLTPA # —

Point Location MLTS Main Path western terminus parallel to

Old Mammoth Rd.

USFS Route Designation #

Documented By: Sharon and Malcolm Clark **Date:** 9/22/06

Phone: (760) 924-5639 Email: srclark@npgcable.com

GENERAL	SUMMER	NOTES:
Summer Use Y	=	N N
Winter Use N	Backcountry	Informal trail continues west to Minaret and Old
Urban Limit N	General Access Point	
Parking N	Biking	Minaret on north side of Mammoth Creek park
Public Transport N	Unpaved	
Signage N	·	Y Pull-off on south side of Old Mammoth Rd.
Bathroom N	Road	
WINTER	Birding	N
Backcountry	Boating Access	
General Access Point N	Motor	N
Kicker Zone N	Non-Motor	N
Ski/Snowboard N	Bouldering	N
Ski/Snowboard Access N	Bow Hunting	N
Ski/Snowboard Egress N	Camping	-
Biathlon N		N
Dog Sledding N	RV	N
Ice Climbing N	Caving	N
Ice Fishing N	Climbing	N
Ice Skating N	Equestrian	
MMSA	Commercial Packing	N
Access Point N	=	N
Egress Point N	Trail Riding	
Nordic	Commercial Trail Riding	N
Groomed, Fee Area N	Fall Color Viewing	<u>N</u>
Groomed, Public N	Fishina	-
Ungroomed, Public N	Lakes from Shore	N I
Pets	Streams/Creeks	
Area N	Frisbee Golf	N
Walking N	Hiking/Walking	-
Snowmachine 5	Paved	<u>v</u>
Trail N	Unpaved	
Open Area N	OHV	"
Snowplay	ATV	N
Fee Area N	Motorcycle	
Public N	Pets	"
Snowshoe	Area	N
Trail	Walking	
Open Area N	Running	'
Vistas N	Cross-Country	₹
Winter Camping N	-	'n l
Winter Hiking/Walking	Swimming Access	<u>N</u>
Groomed N	Vistas	N
4-Season N	Wildflowers	N
Workforce N	Workforce	N



Photo #1 Notes Signage photo



Photo #2 Notes Site photo



Photo #3 Notes Site photo



Photo #4 Notes Site photo

New MLTPA # Old MLTPA #

0153

POINT NAME Path along Snowcreek V fence line New MLTPA # 0158
Old MLTPA # —

Point Location Pathway following fence line from Tamarack

St. to SW corner of Snowcreek V

USFS Route Designation #

Documented By: Greg Hadfield **Date:** 9/24/06

Phone: (760) 709-1255 Email: greghad@gmail.com

CENEDAL	CUMMED	NOTES:
GENERAL	SUMMER	
Summer Use N	Automobiles	N Private property
Winter Use Y	Backcountry	
Urban Limit Y	General Access Point	<u>N</u>
Parking N	Biking	_
Public Transport N	Unpaved	
Signage N	Paved	
Bathroom N	Road	
WINTER	Birding	N
Backcountry	Boating Access	
General Access Point N	Motor	
Kicker Zone N	Non-Motor	<u>N</u>
Ski/Snowboard N	Bouldering	N
Ski/Snowboard Access N	Bow Hunting	<u>N</u>
Ski/Snowboard Egress Y	Camping	_
Biathlon N	Tent	N
Dog Sledding N	RV	N
Ice Climbing N	Caving	N
Ice Fishing N	Climbing	N
Ice Skating N	Equestrian	-
MMSA	Commercial Packing	N
Access Point N	Packing	N
Egress Point N	Trail Riding	N
Nordic	Commercial Trail Riding	N
Groomed, Fee Area N	Fall Color Viewing	N
Groomed, Public N	Fishing	
Ungroomed, Public N	Lakes from Shore	N
Pets	Streams/Creeks	
Area N	Frisbee Golf	N
Walking N	Hiking/Walking	"
Snowmachine	Paved	N
		
Trail N	Unpaved	<u> </u>
Open Area N	OHV	
Snowplay	ATV	
Fee Area N	Motorcycle	<u>N</u>
Public N	Pets	
Snowshoe	Area	
Trail N	Walking	<u>N</u>
Open Area N	Running	_
Vistas N	Cross-Country	N
Winter Camping N	Trail	N
Winter Hiking/Walking	Swimming Access	N
Groomed N	Vistas	N
4-Season N	Wildflowers	N
Workforce N	Workforce	N



Photo #1 Notes Site photo



Photo #2 Notes Site photo



Photo #3 Notes Site photo



Photo #4 Notes Site photo



New MLTPA # 0158 Old MLTPA #

POINT NAME Burrow Pit/Kerry Meadow access New MLTPA # 0163 at Sherwin Creek Rd. Old MLTPA # —

Point Location Burrow Pit/Kerry Meadow access at Sherwin

Creek Rd.

USFS Route Designation #

Documented By: John Wentworth **Date:** 11/2/06

Phone: (760) 934-3154 Email: johnwentworth@mltpa.org

Alt Phone: (760) 934-1279

GENERAL	SUMMER	NOTES:
		INOTES.
Summer Use Y Winter Use N	,	
	Backcountry	
Urban Limit N	General Access Point Y	
Parking Y	Biking	
Public Transport N	Unpaved Y	
Signage Y	Paved N	
Bathroom N WINTER	Road N Birding N	
Backcountry	Boating Access	
General Access Point N	Motor N	
Kicker Zone N	Non-Motor N	
Ski/Snowboard N	Bouldering N	
Ski/Snowboard Access N	Bow Hunting N	
	_	
Ski/Snowboard Egress N	Camping	
Biathlon N	Tent N	
Dog Sledding N	RV N	
Ice Climbing N	Caving N	
Ice Fishing N	Climbing N	
Ice Skating N	Equestrian	
MMSA	Commercial Packing Y	
Access Point N	Packing Y	
Egress Point N	Trail Riding Y	
Nordic	Commercial Trail Riding Y	
Groomed, Fee Area N	Fall Color Viewing Y	
Groomed, Public N	Fishing	
Ungroomed, Public N	Lakes from Shore N	
Pets	Streams/Creeks N	
Area N	Frisbee Golf N	
Walking N	Hiking/Walking	
Snowmachine	Paved N	
Trail N	Unpaved Y	
Open Area N	ону	
Snowplay	ATV Y	
Fee Area N	Motorcycle Y	
Public N	Pets	
Snowshoe	Area Y	
Trail N	Walking Y	
Open Area N	Running	
Vistas N	Cross-Country N	
Winter Camping N	Trail Y	
Winter Hiking/Walking	Swimming Access N	
Groomed N	Vistas	
4-Season N	Wildflowers Y	
Workforce N	Workforce N	



Photo #1 Notes Site photo



Photo #2 Notes Signage photo




Photo #3 Notes Site photo



Photo #4 NotesCondition photo

New MLTPA # 0163 Old MLTPA # - POINT NAME MLTS Main Path at south terminus New MLTPA # 0169
of dirt path from College Pkwy. Old MLTPA # —

Point Location MLTS Main Path at south terminus of dirt

path from College Pkwy.

USFS Route Designation #

Documented By: John Wentworth **Date:** 12/6/06

Phone: (760) 934-3154 Email: johnwentworth@mltpa.org

Alt Phone: (760) 934-1279

GENERAL	SUMMER	NOTES:
Summer Use Y	Automobiles N	
Winter Use N	Backcountry	
Urban Limit N	General Access Point N	
Parking N	Biking	
Public Transport N	Unpaved Y	
Signage Y	Paved Y	
Bathroom N	Road N	
WINTER	Birding N	
Backcountry	Boating Access	
General Access Point N	Motor N	
Kicker Zone N	Non-Motor N	
Ski/Snowboard N	Bouldering N	
Ski/Snowboard Access N	Bow Hunting N	
Ski/Snowboard Egress N	Camping	
Biathlon N	Tent N	
Dog Sledding N	RV N	
Ice Climbing N	Caving	
Ice Fishing N	Climbing	
Ice Skating N	Equestrian	
MMSA	Commercial Packing N	
Access Point N	Packing N	
Egress Point N	Trail Riding N	
Nordic	Commercial Trail Riding N	
Groomed, Fee Area N	Fall Color Viewing N	
Groomed, Public N	Fishing	
Ungroomed, Public N	Lakes from Shore N	
Pets	Streams/Creeks N	
Area N	Frisbee Golf N	
Walking N	Hiking/Walking	
Snowmachine	Paved Y	
Trail N	Unpaved Y	
Open Area N	OHV	
Snowplay	ATV N	
Fee Area N	Motorcycle N	
Public N	Pets	
Snowshoe	Area Y	
Trail N	Walking Y	
Open Area N	Running	
Vistas N	Cross-Country Y	
Winter Camping N	Trail Y	
Winter Hiking/Walking	Swimming Access N	
Groomed N	Vistas	
4-Season N	Wildflowers N	
Workforce N	Workforce N	



Photo #1 Notes Signage photo



Photo #2 Notes Site photo



Photo #3 Notes Site photo



Photo #4 Notes Site photo

New MLTPA # 0169 Old MLTPA # — POINT NAME Mill St. at UGB New MLTPA # 0190
Old MLTPA # -

Point Location Mill St. at UGB

USFS Route Designation # -

Documented By: Kim Stravers **Date:** 8/23/07

Phone: (760) 934-3154 Email: kimstravers@mltpa.org

Alt Phone: (949) 632-7882

GENERAL	SUMMER	NOTES:		
Summer Use Y	Automobiles N	UGB point of	only	
Winter Use N	Backcountry	Road may b	e private property	
Urban Limit Y	General Access Point N			
Parking N	Biking			
Public Transport N	Unpaved Y	GPS	N37 37.532	
o.			W440 F0 FF0	
Signage N	Paved N		W118 59.559	
Bathroom N	Road N			
WINTER	Birding N			
Backcountry	Boating Access			
General Access Point N	Motor N			
Kicker Zone N	Non-Motor N			
Ski/Snowboard N	Bouldering N			
Ski/Snowboard Access N	Bow Hunting N			
Ski/Snowboard Egress N	Camping			
Biathlon N	Tent N			
Dog Sledding N	RV N			
Ice Climbing N	Caving N			
Ice Fishing N	Climbing N			
Ice Skating N	Equestrian			
MMSA	Commercial Packing N			
Access Point N	Packing N			
Egress Point N	Trail Riding Y			
Nordic	Commercial Trail Riding N			
Groomed, Fee Area N	Fall Color Viewing N			
Groomed, Public N	Fishing			
Ungroomed, Public N	Lakes from Shore N			
Pets	Streams/Creeks N			
Area N	Frisbee Golf N			
Walking N	Hiking/Walking			
Snowmachine	Paved N			
Trail N	Unpaved Y			
Open Area N	OHV			
Snowplay	ATV N			
Fee Area N	Motorcycle N			
Public N	Pets			
Snowshoe	Area N			
Trail N	Walking N			
Open Area N Vistas	Running			
1.00.00	Cross-Country Y			
Winter Camping N	Trail N			
Winter Hiking/Walking	Swimming Access N			
Groomed N	Vistas			
4-Season N	Wildflowers N			
Workforce N	Workforce N			

Photo #1 Notes



Photo #2 Notes





Photo #4 Notes

